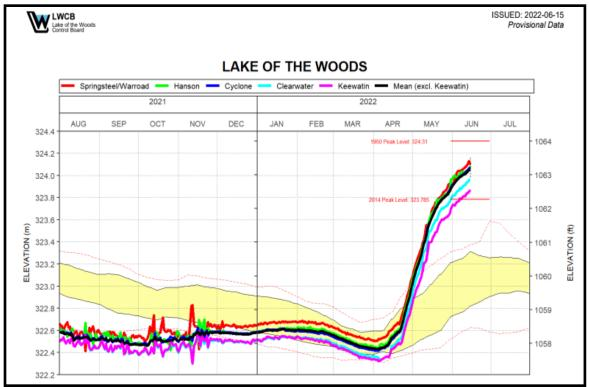

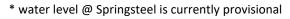
Graceton Beach Daily Observation: June 14th, 2022



Observation Data	Date	6/14/2022
	Time	9:00am
	Observer Name	Don Krause
	Photos Taken	Yes
Weather Data	Wind Direction (Azimuth)	40
	Wind Speed (mph)	13.8
/ea Da	Measured Speed (mph)	3.3
>	Cloud Cover	Overcast
Data	Distance of Water from Toe of Slope	Other water is covering rocks and eating shoreline
Conditions/Water Level Data	Wave Description	Medium Height, Some White Caps, Boating Possible
	General Satisfaction	Level is Very High, Shoreline is Threatened
ioi	Volunteer Obs Water Level	NA
dị	Water Level @ Springsteel	1063.45
, no	Water Level Diff from	NA
0	Springsteel	IVA

^{*} yellow band is the targeted water level range

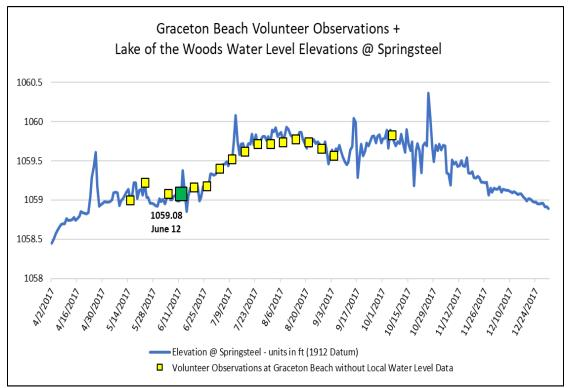






Facing N Facing E

Graceton Beach Daily Observation: June 12th, 2017



Observation Data	Date	6/12/2017
	Time	5:30pm
	Observer Name	Don Krause
	Photos Taken	Yes
Weather Data	Wind Direction (Azimuth)	110
	Wind Speed (mph)	9.2
	Measured Speed (mph)	4
	Cloud Cover	Clear
Conditions/Water Level Data	Distance of Water from	Water is Touching the Toe
	Toe of Slope	(Bottom of the Bank)
	Wave Description	Ripples
	General Satisfaction	Levels are Good, Water Levels are Satisfactory
	Volunteer Obs Water Level	NA
	Water Level @ Springsteel	1059.08
	Water Level Diff from	NA
	Springsteel	IVA







Facing NW Facing N Facing SE <u>Click Here to Go Back to Main Hydrograph</u>